




Steeple Claydon Parish Council



STREE CLATION

Agenda

- Introduction
- Summary of the project
- Timings
- Impacts on the village
- Opportunities for the village
- ► Q&A
- Action plan



Introduction



- HS2 is coming
- Activity to date BCC/ petitioning
- Opportunities for the village
- Output from this meeting
 - Understanding the village's views
 - Establish an HS2 team
 - Agree what we want for the village
- Not here to object to HS2



Summary of the project



- High speed rail line from London to Birmingham
- > On route of old railway through our area
- Crossing point with E–W Rail
- Location of the Infrastructure Maintenance Depot



Timings



- Royal Assent February
- Advance works power and gas
- Enabling works 2017 2018
- Main works
 - Appoint mid 2017
 - Design development and approvals
 - Main works start on site late 2018



Timings




				Ena	Enabling 💛 D					esigning			> Building			
Activities	2016				2017				2018				2019			
	Qı	Q2	Q3	Q4	Qı	Q2	Q3	Q4	Qı	Q2	Q3	Q4	Qı	Q2	Q3	Q4
Hybrid Bill	BILL P	ROCES	S		Roya Asser											
GI Works	SITE INVESTIGATIONS															
Ecology Surveys		E SURV	'EYS													
Enabling Works	SITE ENABLING WORKS															
Main Works	STAGE 1								STAGE 2							

Enabling works




- Surveys (ecology, arboriculture, topographic, structural, demolition)
- Watercourse works including modelling
- Archaeology
- Advance planting & landscaping
- Habitat creation and species translocation
- Site clearance and compound creation
- Utility diversions
- Highway surveys, reviews, upgrades and diversions



Main works - rail



- Road diversions and bridges
- Formation and track bed
- Overhead power supply
- Signalling



Main works - rail

Charndo



Steeple Claydon

To.


- - -

The route is primarily in a cutting (green) but then goes onto an embankment (gold) as it comes up to Twyford and crosses Padbury Brook with a short viaduct (red).

Main works – IMD

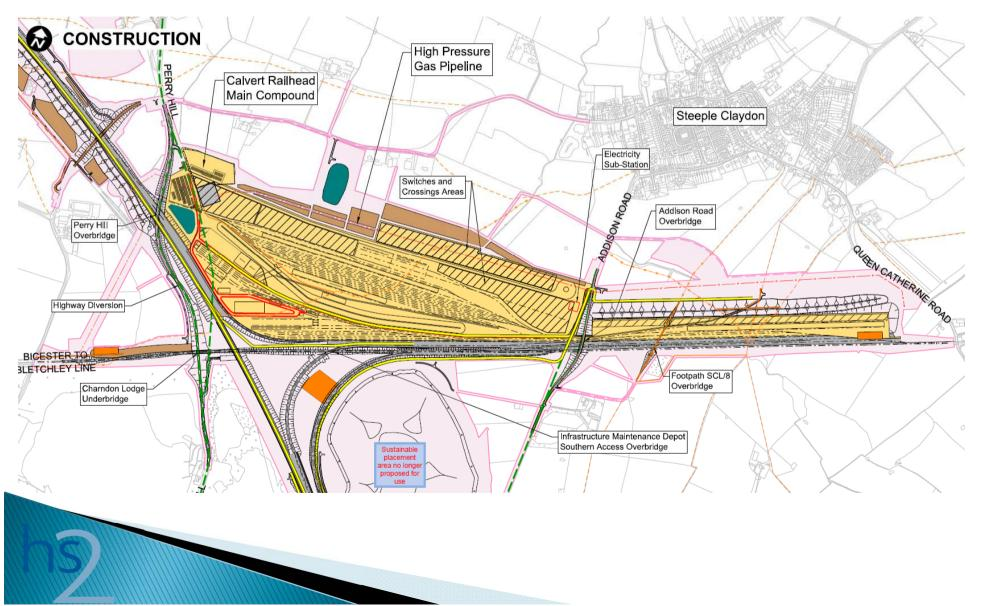


- Earthworks and utilities
- Siding construction including Calvert Railhead Main Compound
- Use of site for the stages of construction
- Main IMD structures
- Removal of the railhead (2016)



Main works – IMD





First things we'll see




- Ground investigations
 - Access to agreed borehole positions
- HV electricity cable E Claydon to Bicester
 - Major trenching
 - Access points
 - Hedgerow breakthrough points
- Gas main
 - As electricity
- Survey work
 - Light vehicles, people, technology



Enabling works



- First contractor that we will have significant interaction with is the Enabling Works Contractor
- Fusion' a joint venture of three contractors
- They will work with HS2 to develop the detail
- When this is done they will share the detail with us
- We want to be involved in the development of the detail



Why should Fusion care?



- They will have a penalty and reward mechanism in their contract
- Complaints and community activities will be significant part of this assessment
- The contractors have CSR policies encouraging them to engage with those they affect
- They are required to register with the Considerate Constructor scheme (Video)





- HS2 construction lorry routes are identified in the Environmental Statement
- Traffic flows assessed in the Environmental Statement were anticipated worst case scenario
- Traffic flows include:
 - HS2 construction staff journeys to work
 - HS2 general construction traffic
 - Mass haul movement of earthworks
- Highway Authorities will be consulted on the Local Traffic Management Plan
- Current consultation





- Worksites generating more than 24 LGV (>7.5tn) two-way lorry movements a day will require approval from the Local Planning Authority.
- The Schedule 17 submission for approval will include:
 - List of roads for approval
 - Written Statement (with reference to Local Traffic Management Plan (LTMP) information
 - Plan of the Routes



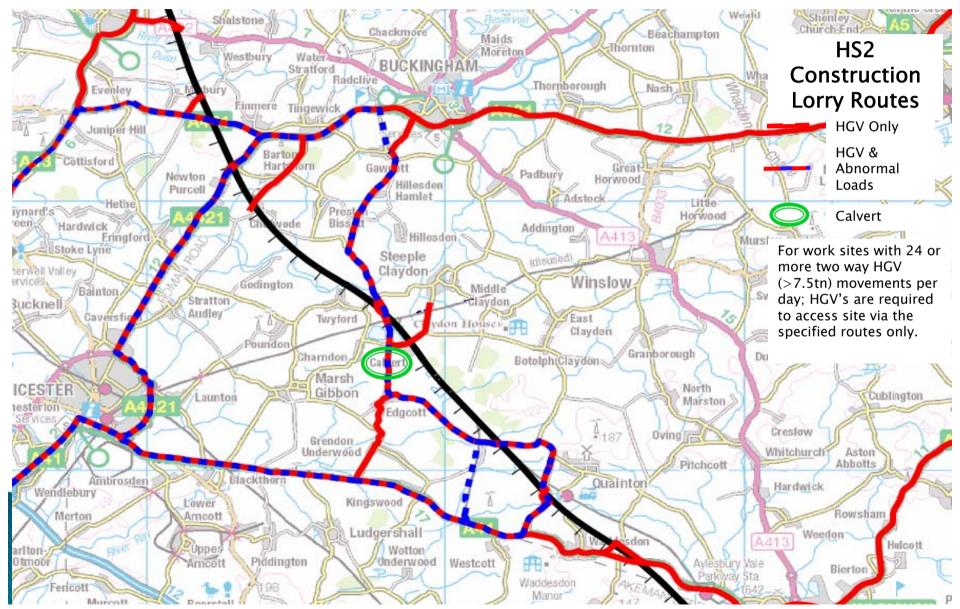
The Routewide Traffic Management Plan states that Route Management Improvement and Safety Plans (ROMIS) will be prepared to set out the routes to be approved, to consider the physical changes necessary to enable their safe use by Large Goods Vehicles. Changes could include physical changes to the road such as bridges as well as measures such as vehicle tracking or turning restrictions.












What's in it for us?



- Employment opportunities construction and operation
- Village improvement infrastructure
- Road network improvement
- A share of the £1m mitigation fund
- Community Environment Fund
- Business and Local Economy Fund
- £15m + access to some of £10m
- Property compensation for blight



CEF



- to add benefit over and above committed mitigation and statutory compensation to communities along the route that are demonstrably disrupted by the construction of HS2
- 'CEF Local' will focus on quality of life and environment in individual communities (grants up to £75,000)
- 'CEF Strategic' will focus on large projects across several communities and address strategic concerns (grants fro £75,000 to £1million)
- applications for both CEF grants will be invited from communitybased voluntary organisations, charitable and not-for-profit bodies, social enterprises, schools and local authorities

BLEF



- to add benefit over and above committed mitigation and statutory compensation to support local economies that are demonstrably disrupted by the construction of HS2
- for local business support organisations, including local authorities
- projects which will help maintain business activity in local communities
- applications will be invited for capital or revenue grants from £10,000 up to a maximum of £1 million

What we might do



- Install more traffic monitoring
- Traffic calming
- More parking
- One way system round the Co-Op
- Community projects including
 - Village based information centre
 - Recreation ground investment
 - Footpath network in the village
 - Footpath network around the village
 - Cycle routes National cycle route and inter-village



Information and contacts



- HS2 website search for HS2
- > 24/7 HS2 phone line
- 24/7 Contractor phone line
- Local information centre
- Statements and documents from Bucks CC
- Statements from AVDC particularly relating to planning
- Our local forum?

Action plan



- What do you want
- How should we manage it?
- Relationship with the Parish Council
- Volunteers leaders and supporters







Steeple Claydon Parish Council

